



#### Tour 2: The River

#### **CONTENTS**

page 2 Laporte

page 3 Fort Collins Museum & Discovery Science Center

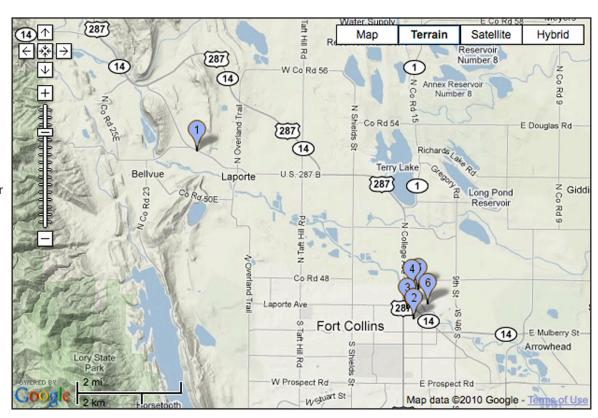
page 4
Old Town Fort Collins

page 5 Old Fort Collins Heritage Park

page 6 Gustav Swanson Natural Area

page 7
Buckingham Park

pages 8-9
The River Crossword
Puzzle activity



#### Preparing for your trip

Exploring the stops on Tour 2, you'll be spending most of your time in urban or suburban areas along the Cache la Poudre River. While this means you'll find more easy protection from the elements, your new challenge will be typically civilized: finding parking. Especially when exploring Old Town Fort Collins, we recommend that you download the parking map that you'll find on that page of the website.

You'll still have some good wildlife watching opportunities, especially at Gustav Swanson Natural Area, so remember your binoculars. We also highly recommend the cinnamon rolls at Vern's in Laporte, just west of the tour stop.

You'll find directions for each stop on the tour, along with an activities page, in the rest of this guide. Print it and bring it along on your journey.





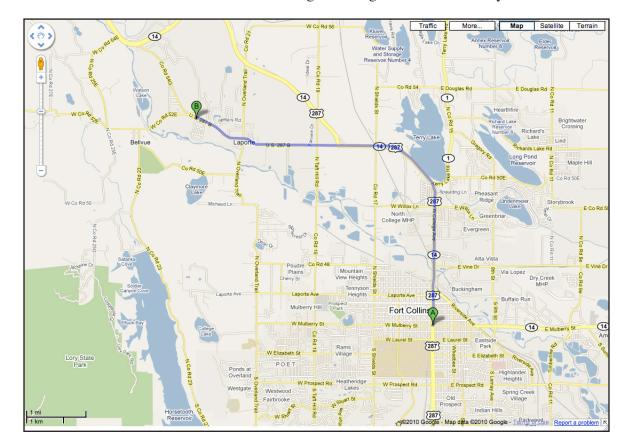
### Laporte

#### 6.8 mi – starting at College Ave and Mulberry in Fort Collins

Food: No

Water: No

Restrooms: No



Head north on College Ave/US 287 N toward W Magnolia St 4.2 mi

Continue to follow US 287 N

Continue onto County Rd 54G/US 287 B 2.5 mi

Turn left at Galway Drive, destination (Antoine Janis marker)
will be on the right

151 ft





# Fort Collins Museum & Discovery Science Center 0.3 mi – starting at College Ave and Mulberry in Fort Collins

Food: No

Water: Yes

Restrooms: Yes



Head east on E Mulberry

0.1 mi

Turn right on Mathews St Destination will be on the right

0.2 mi

www.fcmdsc.org/trails

3





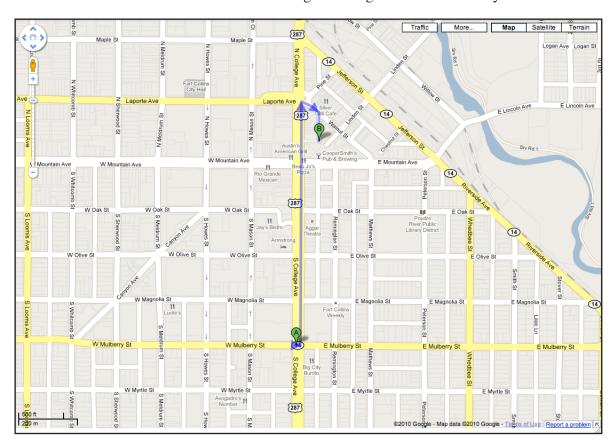
#### Old Town Fort Collins

0.6 mi – starting at College Ave and Mulberry in Fort Collins

Food: Yes

Water: Yes

Restrooms: Yes



Head north on College Ave

0.5 mi

Turn right on Walnut St

236 ft



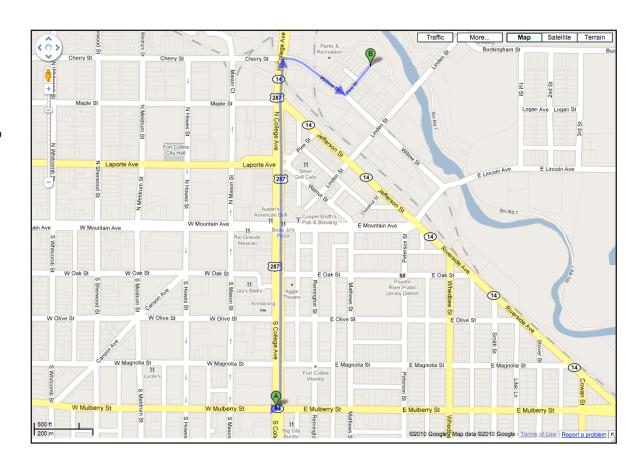


### Old Fort Collins Heritage Park 1.0 mi – starting at College Ave and Mulberry in Fort Collins

Food: No

Water: No

Restrooms: No



| Head north on College Ave  | 0.7 mi |
|--|--------|
| Turn right on Willow St  | 0.2 mi |
| Take the first left onto Pine St Destination will be on the left | 423 ft |



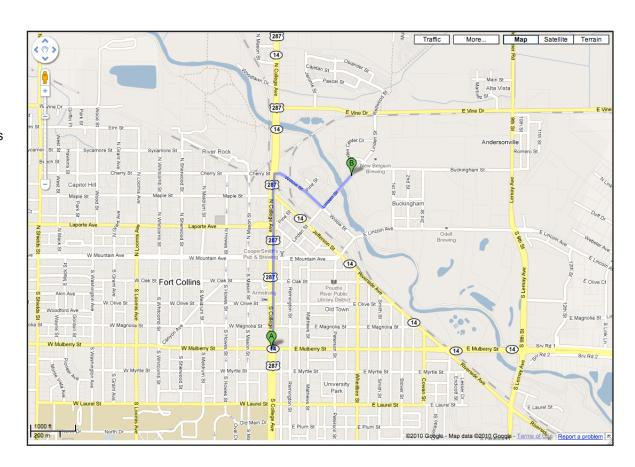


### Gustav Swanson Natural Area 1.2 mi – starting at College Ave and Mulberry in Fort Collins

Food: No

Water: No

Restrooms: Yes



| Head north on College Ave  | 0.7 mi |
|--|--------|
| Turn right on Willow St  | 0.3 mi |
| Take the second left onto Linden St<br>Cross the bridge, destination will be on the left | 0.2 mi |





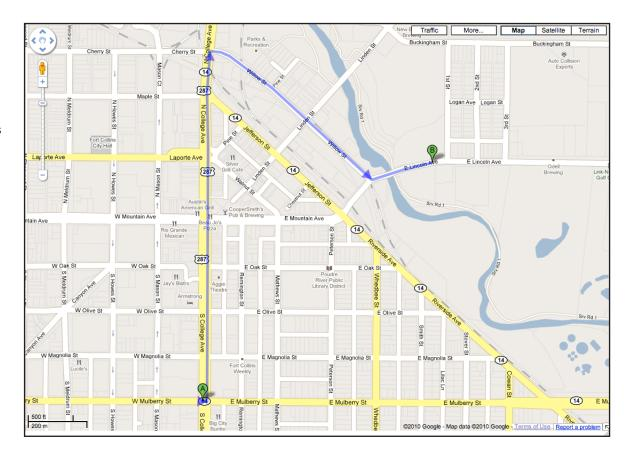
### **Buckingham Park**

#### 1.2 mi – starting at College Ave and Mulberry in Fort Collins

Food: No

Water: Yes

Restrooms: Yes



Head north on College Ave 0.7 mi

Turn right on Willow St 0.4 mi

Turn left at E Lincoln Ave Destination will be on the left

0.1 mi



**ACROSS** 

# Trails of Northern Colorado exploring cultural and natural heritage



### Tour 2 Activity: the River Crossword Puzzle

| 1 m                          | neans "hide the pow  | der," the name of the     | river running through   |
|------------------------------|----------------------|---------------------------|-------------------------|
| Fort Collins.                | •                    | ·                         | 5 5                     |
| 2, A French-Canadian trap    | per and diplomat, A  | ntoine wa                 | s the first             |
| homesteader in the Poudre    | Valley.              |                           |                         |
| 3. Built in 1903, the first  | official library was | a l                       | ibrary building.        |
| 4. An early means of trans   | portation that usua  | lly had four horses pull  | ing it was the          |
| 5. The heart of Fort Collin  | <br>s is called      |                           |                         |
| 6                            | was the first        | name of LaPorte.          |                         |
| DOWN                         |                      |                           |                         |
| 1,                           |                      |                           |                         |
| 2. One of the "City Father   | s,"                  | , gave the                | Colorado Central        |
| Railway land to build a rail | vay, train depot, ar | nd rail yards.            |                         |
| 3. The first county seat we  |                      |                           |                         |
| 4. The M                     | useum was built as ( | a citizen initiative, ope | ning its doors in 1941. |
| 5. Red Cloud's niece,        |                      | , spent 20 yea            | ars raising a large     |
| family along the banks of t  |                      |                           |                         |
| 6                            | was the beloved      | mascot at Fort Collins    | ' train depot in the    |
| 1930s and 1940s.             |                      |                           |                         |
| LaPorte                      |                      | Colona                    | Janis                   |
| Annie Old Town               | Camp Collins         | Joseph Mason              | Overland Stage          |
| Pioneer Cache I              |                      |                           |                         |





### Tour 2 Activity: the River Crossword Puzzle

